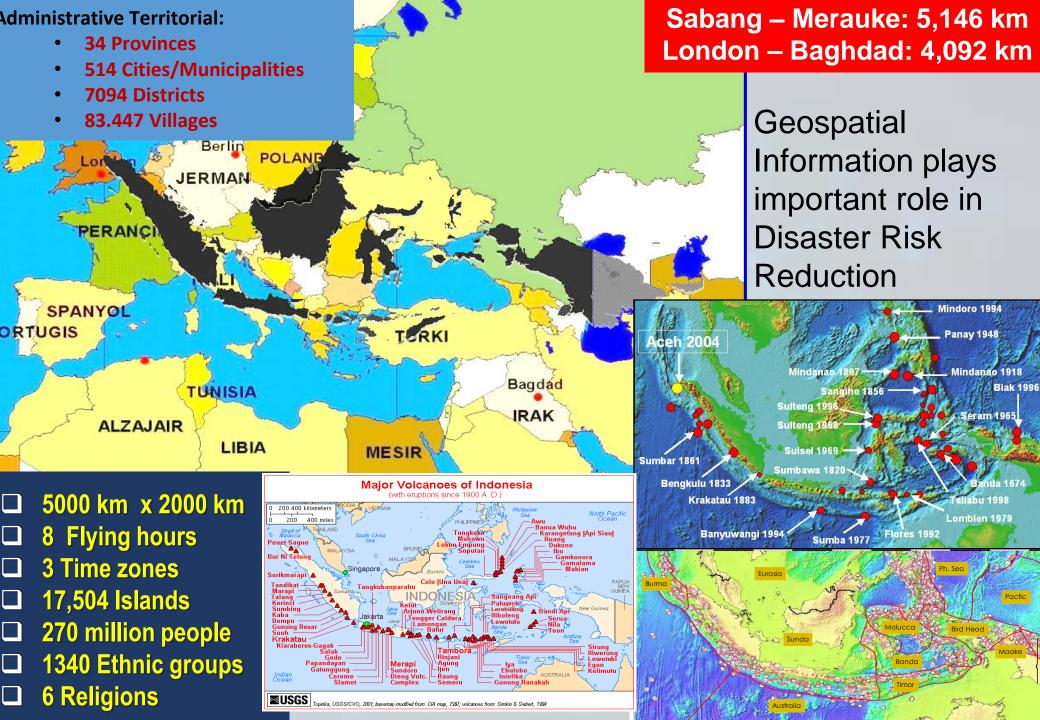
Integrated Geospatial Information Management

- A Leadership Role



ANTONIUS B WIJANARTO Geospatial Information Agency (BIG) INDONESIA Deqing, Zhejiang, China, October 22, 2019



Overlapping Permits due to Non Unified Thematic Maps

Topographic Map (RBI)

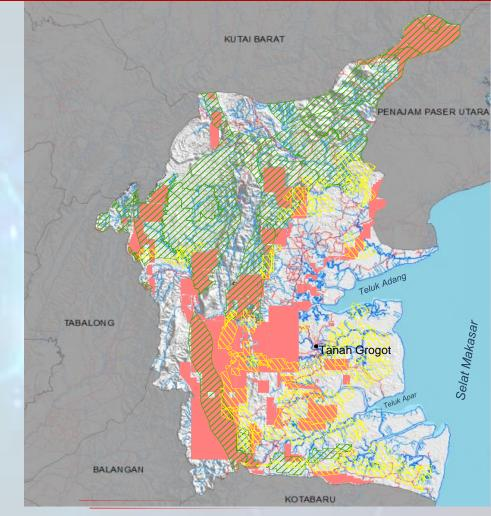
Permits of Mining Sector

Permits of Forestry Sector

Permits of Cadastral Sector

THE OVERLAPPING CREATES LEGAL, SOCIAL, ECONOMIC & ENVIRONMENTAL CONFLICTS :

✓ Lead to unattractive investment condition.
✓ Hampering the development process.
✓ Delaying the project completion.
✓ Wasting the energy of development.





ONE MAP POLICY PROGRAM ACCELERATION



2

3

President's 6 directives for OMP Dec 11th, 2018 Ministries/Agencies create necessary additional Thematic Maps to overcome Land Use Conflicts

Ministries/Agencies/Local Gov't utilize all of the indicative conflicting thematic data to overcome conflicts

Ministries/Agencies/Local Gov't utilize all of the thematic
data for development program spatially

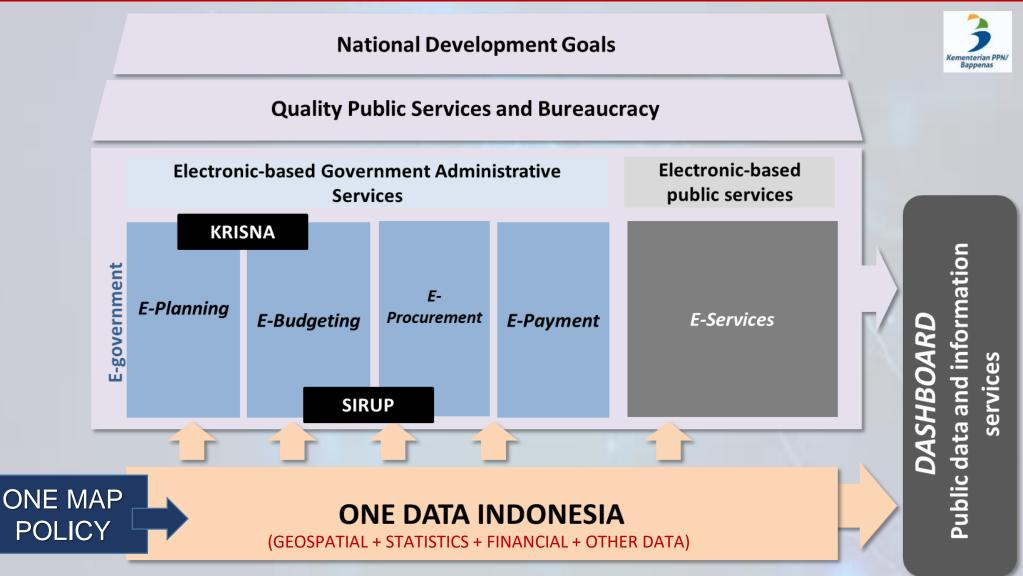
Ministries/Agencies/Local Gov't must work together in the field to overcome Land Use Conflicts

Local Gov't must finalized the administrative boundary problem, assisted technically by BIG.

BIG must prepare (1) data updating mechanism, (2) large scale base maps; so that (3) Ministries/Agencies/ Local Govt can prepare their large scale thematic maps

FROM ONE MAP TO ONE DATA POLICY

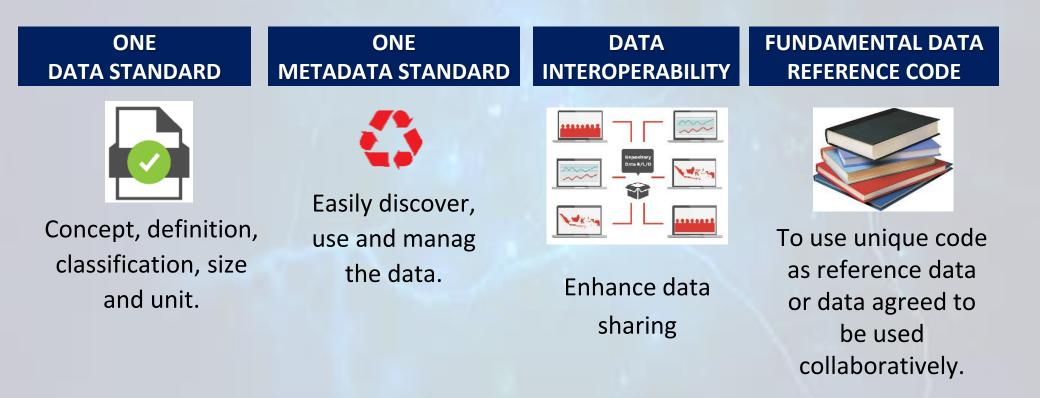
Presidential Regulation Number 39/2019: One Data Indonesia



4 Principles

One Data

Indonesia



STRATEGIC PLAN 2020 - 2024

GEODETIC CONTROL NETWORK DENSIFICATION

LARGE SCALE BASE MAP ACCELERATION AT 1:5000 BY 2024

STRENGTHENING NSDI

GEO - STATISTICS INTEGRATION

STRENGTHENING HUMAN RESOURCE IN GEO-INFORMATION

LEGAL AND POLICY DEVELOPMENTS

Presidential Speech on August 16, 2019



"... Data is our new resource, it is now more valuable than oil ..."

THANK YOU